

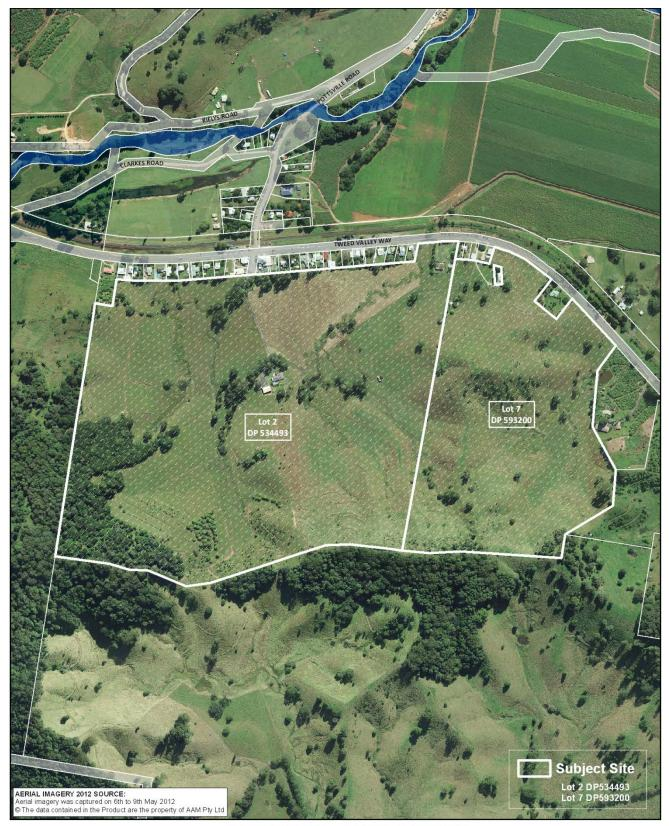
Locality Plan

Planning Proposal PP10/0007 -- Lot 2 DP 534493 and Lot 7 DP 593200 Tweed Valley Way, Mooball



Figure 1 Subject site locality plan

3 | Page



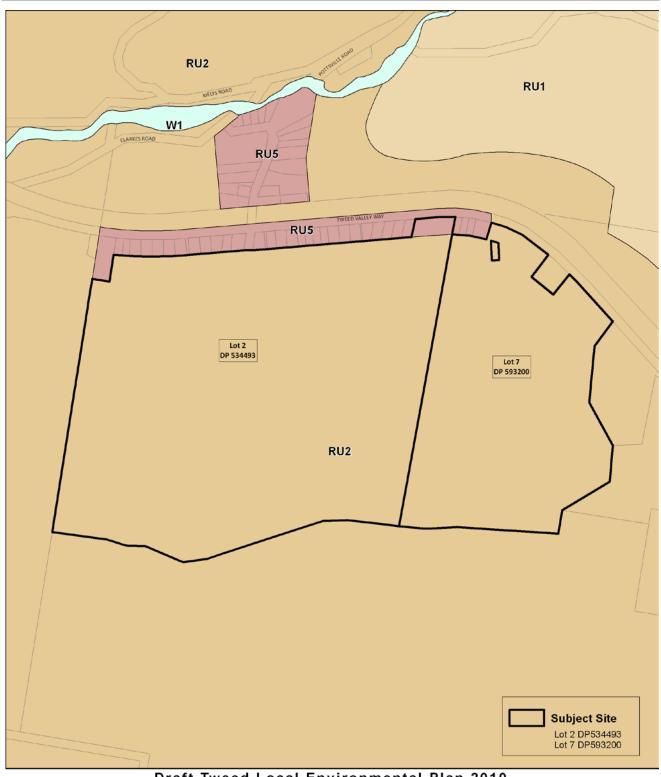
Aerial Photo - taken May 2012

Planning Proposal PP10/0007 -- Lot 2 DP 534493 and Lot 7 DP 593200 Tweed Valley Way, Mooball



Figure 2 Subject site properties

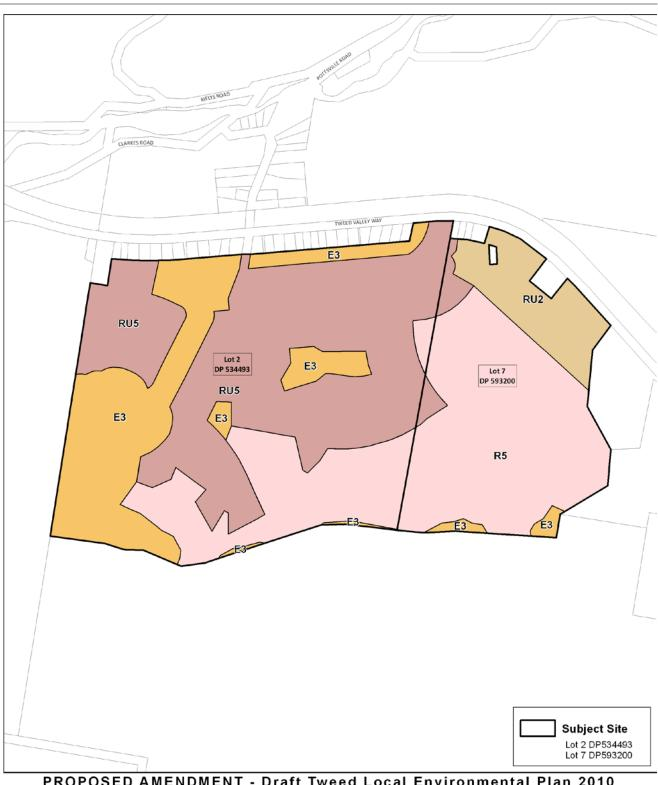
4 | Page



Draft Tweed Local Environmental Plan 2010 Planning Proposal PP10/0007 -- Lot 2 DP 534493 and Lot 7 DP 593200 Tweed Valley Way, Mooball



Figure 4 Current Tweed LEP 2000 Zoning Translations to the Standard LEP Zoning



PROPOSED AMENDMENT - Draft Tweed Local Environmental Plan 2010 Planning Proposal PP10/0007 -- Lot 2 DP 534493 and Lot 7 DP 593200

Tweed Valley Way, Mooball LAND ZONING E3 Environmental Management SP2 Infrastructure RU2 Rural Landscape R5 Large Lot Residential RU5 Village Esclaimer: While every care is taken to ensure the accuracy of this data. To end Shiro Comodi makes no representations or warranties expressed or implied, stantancy or otherwise, about its contract of the second 50 100 150 M 1:7,500 @ A4 Portrait DO NOT SCALE
COPY ONLY - NOT CERTIFIED T | (02) 6670 2400 | 1300 292 872 F | (02) 6670 2429 W | www.tweed.nsw.gov.au E | planningreform s@tweed.nsw.gov.au SHIRE COUNCIL Map Projection: Universal Transverse Mercator Horizontal Datum: Geodetic Datum of Australia 19 Grid: Map Grid of Australia, Zone 56 Date Printed: 02 April, 2014

Proposed translation to the Standard LEP Template Figure 6

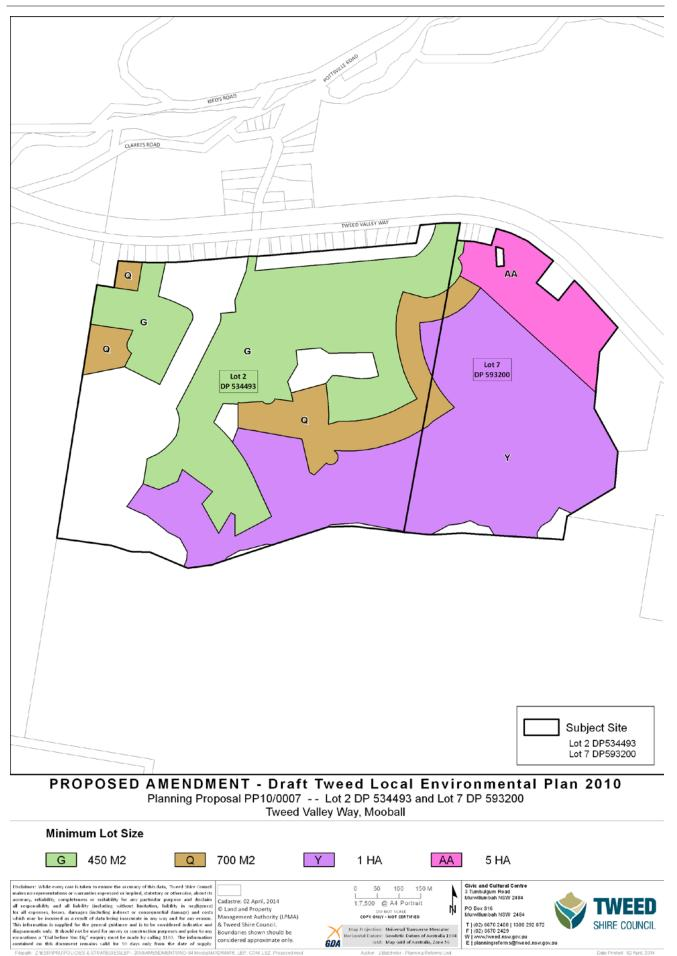


Figure 7 Proposed minimum lot sizes – Standard LEP Template